### Fairfax County 2019 Housing Hackathon Team: GMU-Geographers

# Linked House Through Spatial Thinking




Kejin Cui, Xiqi Fei, Dan Cheng, Shiyang Ruan, Mengfei Xin, Zhiqi Yu, Liming Zhang, George Mason University Department of Geography and Geoinformation Science



## Introduction





Capital Bikeshare Washington DC Bicycle Rental (https://commons.wikimedia.org/wiki/File:Capital\_Bikeshare\_Wa shington\_DC\_Bicycle\_Rental\_14326445924.jpg) https://www.google.com/search?q=airbnb&rl z=1C1GCEA\_enUS813US813&source=Inm s&tbm=isch&sa=X&ved=0ahUKEwij89CTxY ngAhUGUt8KHaPkCoUQ\_AUIDygC&biw=1 366&bih=577#imgrc=dFoDrPYdPJq8cM:

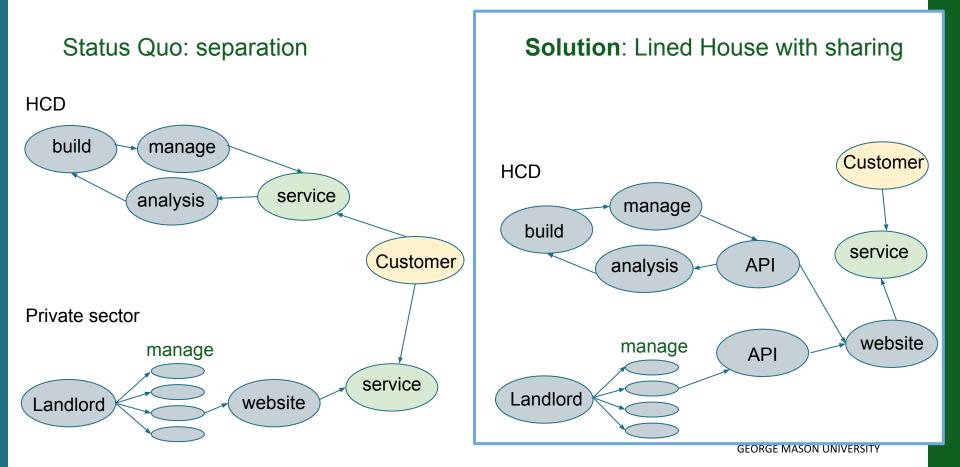
## Link house with individuals

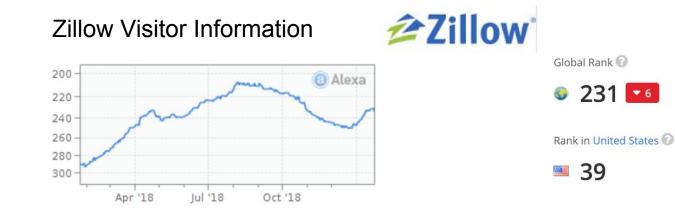
A sharing economy to create synergy between government and industry.



Government is about fairness, market is about efficiency. How can we combine the advantages of these two sides to get synergy?

### **Challenge and Solutions**





VHDA Visitor Information





Global Rank 🕜



Rank in United States

**526,572** 

Source: alexa.com

Linked house advantages:

Standardizing data with accessible API

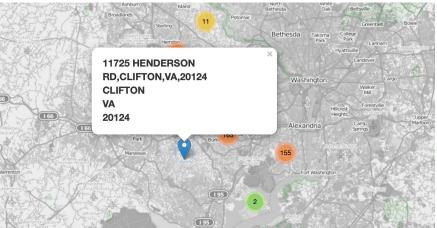
Volunteering mechanism to allow private landlords to contribute

Policy support from the government

Example

Google transit markup language to help create a huge boost of transit apps and websites markets.

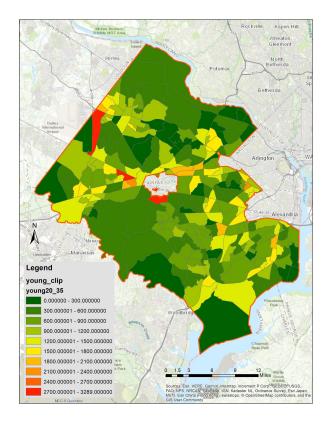


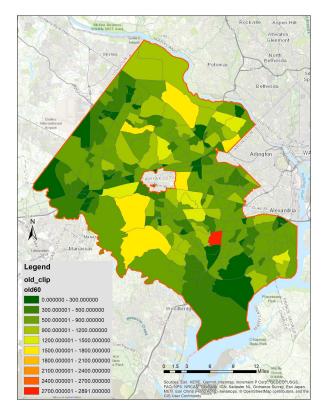




GEORGE MASON UNIVERSITY

#### Spatial Demographic Analysis: Choropleth Map for Young (20-35) and Old (60+)





GEORGE MASON UNIVERSITY

#### Future Work

- Add more functions in our application and help to match older adults and young people together
- Build a platform for landlords and renters to help them communicate conveniently (directly messages)
- Add transportation information (CUE bus stops and Metro stations) to our information platform

# Thanks!

• <u>https://jsbin.com/yanekid/4/edit?html,j</u>s,output