



THE FAIRFAX COUNTY BOARD OF SUPERVISORS

Sharon Bulova, Chairman
Penelope A. Gross, Mason District, Vice Chairman
John C. Cook, Braddock District
John W. Foust, Dranesville District
Kathy L. Smith, Sully District
Pat Herrity, Springfield District
Catherine M. Hudgins, Hunter Mill District
Daniel G. Storck, Mount Vernon District
Jeffrey C. McKay, Lee District
Linda Q. Smyth, Providence District

Bryan Hill, County Executive
Rachel O. Flynn Deputy County Executive

PLANNING COMMISSION

Peter F. Murphy, Springfield District, Chairman
James R. Hart, At-Large, Vice Chairman
James T. Migliaccio, Lee District, Secretary
Timothy J. Sargeant, At-Large, Parlimentarian
Ellen J. Hurley, Braddock District
John C. Ulfelder, Dranesville District
John A. Carter, Hunter Mill District
Julie M. Strandlie, Mason District
Walter C. Clarke, Mount Vernon District
Phillip A. Niedzielski-Eichner, Providence District
Donté Tanner, Sully District
Mary D. Cortina, At-Large

Jill G. Cooper, Executive Director

DEPARTMENT OF PLANNING AND DEVELOPMENT

Barbara Byron, Director
Leanna O'Donnell, Acting Director, Planning Division
Leslie Johnson, Director, Zoning Administration Division
Tracy Strunk, Director, Zoning Evaluation Division
Meghan Van Dam, Chief, Policy & Plan Development Branch
Denise James, Chief, Environment & Development Review Branch
Clara Johnson, Chief, Monitoring & Plan Development Branch
Michelle Stahlhut, Chief, Public Facilities & Plan Development Branch
Graham Owen, Planner III, Policy & Plan Development Branch
Aaron Klibaner, Planner II, Policy & Plan Development Branch
Alexis Robinson, Planner I, Policy & Plan Development Branch
Cedric Suzuki, Planner I, Policy & Plan Development Branch
Daniel White, GIS Analyst III, Information Technology-GIS Branch
Marshall Keeney, GIS Analyst II, Information Technology-GIS Branch

TABLE OF CONTENTS

Schedule for 2019 - 2020 SOUTH COUNTY SITE-SPECIFIC PLAN AMENDMENT PROCESS (SSPA)
SECTION I. FAIRFAX COUNTY PUBLIC INFORMATION SOURCES
2019 - 2020 SOUTH COUNTY SSPA PROCESS6
SECTION II. HOW THE SITE-SPECIFIC PLAN
AMENDMENT PROCESS WORKS9
Scope of the SSPA Process
Nomination Submission Period and Eligibility
Planning Commission Screening
Work Program Implementation
Public Hearings and Decision
Virginia Department of Transportation (VDOT) Review
Tracking the Progress of a Nomination
SECTION III. PARTICIPANTS
Withdrawal
Preparing the Nomination Package
Checklist for Nominator
SECTION V. NOMINATION FORM FOR REFERENCE28
SECTION VI. ELIGIBILITY MAPS33
CREDIT: ALL GRAPHICS FROM FAIRFAX COUNTY FILES



To request this information in an alternate format, call the Department of Clerk Services at (703) 324-2865 or TTY 711 (Virginia Relay Center).



SCHEDULE FOR 2019 - 2020 SOUTH COUNTY SITE-SPECIFIC PLAN AMENDMENT PROCESS (SSPA)

Nomination Submission Period	September 3, 2019 December 3, 2019
Task Forces Appointed by Supervisors	January 2020 - February 2020
Planning Commission Screening Process	
Publication of Nominations Community Screening Meetings Publication of Staff and Task Force Reports	
(2-3 weeks prior to public hearing)	·
Nominations and Mark-Up of the Work Program Board of Supervisors Action Item on Revised Work Program	
Work Program Implementation	
Expedited Track Nominations to Task Forces for Review Task Force Meetings Nomination Withdrawal Deadline Publication of Staff and Task Force Reports (2-3 weeks prior to public hearing) Planning Commission Public Hearings & Mark-Up of Nominations Board of Supervisors Public Hearings & Mark-Up of Nominations	October 2020 November 2, 2020 December 2020 January 2021
Standard Track Nominations to Task Forces for Review Task Force Meetings Begin Nomination Withdrawal Deadline	December 2020 January 2021 - February 2021

SCHEDULE, continued

Nominations not subject to VDOT Chapter 870 Review

Publication of Staff Reports	
(2-3 weeks prior to public hearings)	April 2021
Planning Commission Public Hearings &	
Mark-Up of Nominations	May 2021
Board of Supervisors Public Hearings &	
Mark-Up of NominationsJ	une 2021

Nominations subject to VDOT Chapter 870 Review

Publication of Staff Reports	
(2-3 weeks prior to public hearing)	to be determined
Planning Commission Public Hearings &	
Mark-Up of Nominations	to be determined
Board of Supervisors Public Hearings &	
Mark-Up of Nominations	to be determined

FOR THE LATEST INFORMATION ABOUT SSPA:

Visit https://www.fairfaxcounty.gov/planning-development/plan-amendments/sspa

FOR GENERAL COMPREHENSIVE PLAN INFORMATION:

Visit https://www.fairfaxcounty.gov/planning-development/fairfax-county-comprehensive-plan or call (703) 324-1380, TTY 711 (Virginia Relay)



I. FAIRFAX COUNTY PUBLIC INFORMATION SOURCES 2019-2020 SOUTH COUNTY SITE-SPECIFIC PLAN AMENDMENT PROCESS

Supervisor District Information

Lee District

Supervisor Jeffrey C. McKay

Email: LeeDist@fairfaxcounty.gov

Website: https://www.fairfaxcounty.gov/lee/

Office: (703) 971-6262, TTY 711

Fax: (703) 971-3032

Franconia Governmental Center

6121 Franconia Road Alexandria. VA 22310

Mason District

Supervisor Penelope A. Gross

Email: mason@fairfaxcounty.gov

Website: https://www.fairfaxcounty.gov/mason/

Office: (703) 256-7717, TTY 711

Fax: (703) 354-8419

Mason District Governmental Center

6507 Columbia Pike Annandale, VA 22003

Braddock District

Supervisor John C. Cook

Email: braddock@fairfaxcounty.gov Website: https://www.fairfaxcounty.gov/

braddock/

Office: (703) 425-9300, TTY 711

Fax: (703) 503-9583

Braddock Governmental Center

9002 Burke Lake Road Burke, VA 22015

Mount Vernon District

Supervisor Daniel G. Storck

Email: mtvernon@fairfaxcounty.gov Website: https://www.fairfaxcounty.gov/

mountvernon/

Office: (703) 780-7518, TTY 711

Fax: (703) 780-1491

Mount Vernon Governmental Center

2511 Parkers Lane Mt. Vernon. VA 22306

Springfield District

Supervisor Pat Herrity

Email: springfield@fairfaxcounty.gov Website: https://www.fairfaxcounty.gov/

springfield/

Office: (703) 451-8873, TTY 711

Fax: (703) 451-3047

West Springfield Government Center

6140 Rolling Road Springfield, VA 22152

General Information

Fairfax County website

https://www.fairfaxcounty.gov/

SSPA Web page

Track the progress of the SSPA process and review the latest information: https://www.fairfaxcounty.gov/planning-development/plan-amendments/sspa

Fairfax County Land Use Planning

Facebook Page: https://www.facebook.com/

fairfaxlanduse/

Department of Planning and Development (DPD)

Website: https://www.fairfaxcounty.gov/planning-development

Planning Division, Planner-of-the-Day 8:00 a.m. - 4:30 p.m., Monday through Friday (703) 324-1380, TTY 711 (Virginia Relay) The Herrity Building 12055 Government Center Parkway Suite 730 Fairfax, Virginia 22035

The "Comprehensive Plan Announcements" Email Service

Subscribe to the free service on the county website under the Online Services/Email Subscriptions link under the "About Fairfax County Government" or at https://www.fairfaxcounty.gov/email/lists/. This service will provide timely announcements about the SSPA process, as well as announcements related to the Comprehensive Plan, Plan Amendments, special studies and other planning activity.

The Fairfax County Comprehensive Plan

The Comprehensive Plan (the Plan) is available on the DPD website at https://www.fairfaxcounty-gov/planning-development/fairfax-county-comprehensive-plan. The Web version of the Plan is updated regularly to include new amendments. See the "amended through" date on the header of each page to know when each section was most recently changed as a result of Board of Supervisors action. Individual pages or sections of the Plan can be printed from the website.

Department of Clerk Services

Website: https://www.fairfaxcounty.gov/clerkservices/

Find information about the Department of Clerk Services, the SSPA process, as well as Planning Commission public hearing schedules.

Planning Commission Office

(703) 324-2865, TTY 711 (Virginia Relay) Email: Plancom@fairfaxcounty.gov Fairfax County Government Center 12000 Government Center Parkway, Suite 552 Fairfax, Virginia 22035

Clerk to the Board

(703) 324-3151, TTY 711 (Virginia Relay) Email: ClerktotheBOS@fairfaxcounty.gov Fairfax County Government Center 12000 Government Center Parkway, Suite 552 Fairfax, Virginia 22035

Department of Tax Administration

Website: https://www.fairfaxcounty.gov/taxes/ Search by street address or tax map number for property information.

GIS and Mapping Services

Website: https://www.fairfaxcounty.gov/maps/ to access property identification, zoning, Supervisor District, and other maps. Purchase paper copies of property identification, zoning, Supervisor District, and other maps. (703) 324-2712, TTY 711 (Virginia Relay) Fairfax County Government Center 12000 Government Center Parkway Suite 117 Fairfax VA, 22035-5505



General Information (Cont.)

JADE GIS Web Application

Website: https://www.fairfaxcounty.gov/geoapps/ jade

The JADE GIS web application is an interactive map application that allows easy access to information such as property descriptions, zoning codes, ownership data, and tax assessments. JADE can provide information on every property within Fairfax County.

The Weekly Agenda

This electronic newsletter published by the Office of Public Affairs provides a link to the agenda for Board of Supervisors and Planning Commission meetings. To subscribe, go to the Fairfax County website: https://www.fairfaxcounty.gov/services/. Click on the link for Email Subscriptions under the "About Fairfax County Government" heading, and follow the directions to subscribe to the Weekly Agenda.

Cable Channel 16, also on the Internet

Fairfax County government Cable Channel 16 broadcasts Planning Commission and Board of Supervisors meetings. They also may be viewed by live streaming video at https://www.fairfaxcounty-government-television/. To view a previous Planning Commission meeting, visit https://www.fairfaxcounty.gov/cableconsumer/channel-16/planning-commission-meetings. To view a previous Board of Supervisors meeting, visit https://www.fairfaxcounty.gov/cableconsumer/channel-16/board-supervisors-meetings.

Public Meetings Calendar

Go to https://www.fairfaxcounty.gov/topics/events-meetings and click on the link for Public Meetings. Task Force meetings will be posted at this link as well as on the DPD webpages.

II. HOW THE SITE-SPECIFIC PLAN AMENDMENT PROCESS WORKS

The Site-Specific Plan Amendment (SSPA) process is an opportunity

to participate in Fairfax County's land use planning process by submitting proposals (called nominations) to amend the Area Plan volumes of the Comprehensive Plan (the Plan) and/or the Comprehensive Land Use Plan Map through the Comprehensive Plan Amendment Work Program. The Plan is the guide used by the Planning Commission and the Board of Supervisors to make land use decisions.

The guide outlines the process by which nominations proposing changes to the county's Comprehensive Plan are to be submitted for consideration and review. The nomination form is included on pages 28 - 32 of this booklet.

Scope of the SSPA Process

The SSPA process is overseen by the Planning Commission with coordination from the Department of Planning and Development and the county's Supervisor District Offices. Task Force members are appointed by their respective District's Supervisor. The 2019 - 2020 South County SSPA process includes the Braddock, Lee, Mason, Mount Vernon, and Springfield Supervisor Districts. A map depicting the Supervisor Districts is shown on page 10, and is also available on the county website and is available for purchase at GIS and Mapping Services at the Fairfax County Government Center.

SSPA FAST FACT:

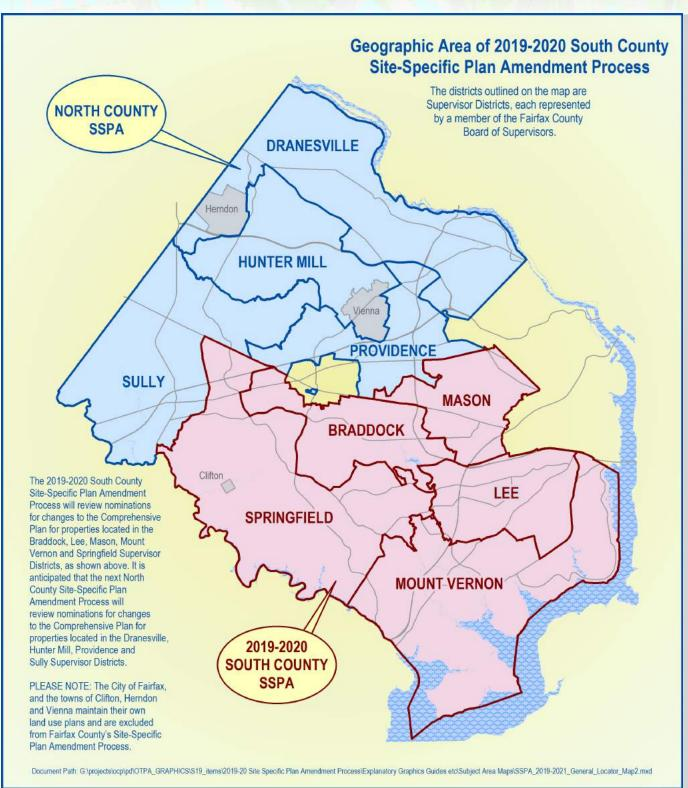
The purpose of the SSPA process is to review proposed changes to the land use recommendations found in the Area Plans and on the Comprehensive Land Use Plan Map.

The SSPA process is designed to consider sitespecific land use recommendations. There are limitations on what properties can be proposed for a Comprehensive Plan change. The following criteria describe the types of proposals that **cannot** be submitted for the SSPA process:

- Land areas that are the subject of any pending Plan amendment or special studies.
- Any land area that was included in any Plan amendment that was adopted since September 3, 2015;
- Changes to the Policy Plan volume of the Comprehensive Plan;
- Amendments affecting countywide systems, such as the countywide transportation network, the countywide trails system, the Bicycle Master Plan, parks and public facilities;

District maps depicting areas that are eligible for nominations in the 2019 - 2020 South County Site-Specific Plan Amendment cycle are included on pages 33 - 38. An interactive map depicting areas that are eligible for nominations in the 2019 - 2020 South County Site-Specific Plan Amendment cycle is available at https://www.fairfaxcounty.gov/planning-development/plan-amendments/spa/south. The map can be used to determine if





their selected site can be considered for land use changes or is not eligible in the current SSPA cycle. A nominator may submit only one nomination for the specific land area proposed for consideration in the SSPA process. This land area may consist of one or many parcels. Only one nomination will be accepted for a particular site per nominator.

Nomination Submission Period and Eligibility

The SSPA process begins with the nomination submission period, which extends from September 3, 2019 to December 3, 2019. In addition to a completed nomination form, the nomination must also include a description of the type of development envisioned under the new Plan, and a written justification. The justification should explain how the proposal would:

- Address an emerging community concern;
- Better implement the Concept for Future Development and not be contrary to long standing county policies established in the Concept for Future Development;

SSPA FAST FACT:

Nominations are the proposals for changes to the Comprehensive Plan that are reviewed and evaluated by staff, community task forces, the Planning Commission and the Board of Supervisors during the SSPA process. See pages 28 - 32 for the nomination form.

- Advance major policy objectives such as:
 - Environmental protection;
 - Revitalization of designated areas;
 - Economic development;
 - Preserving open space;
 - Preserving affordable housing; or
 - Balancing transportation infrastructure and public facilities with growth and development;
 - Respond to actions by others, such as Federal, State, or adjacent jurisdictions as applicable;
 - Reflect implementation of Comprehensive Plan guidance; and/or,
 - Respond to or incorporate research derived from technical planning or transportation studies.

SSPA FAST FACT:

If the nominator is not the property owner of the land area proposed for change, the nominator is required to send a certified letter and map to the property owner(s) about the nomination. See page 23 for a sample of the notification letter.

During the submission period, DPD staff will be available to answer questions about preparing nominations. All nominations are submitted to the Planning Commission office, after which staff will review the nomination to ensure that it meets the submission requirements for the SSPA process. Staff reserves the right to correct errors related to street address, Tax Map Parcel number, acreage or current Plan designation. If the nomination receives preliminary acceptance for review from the Planning Commission staff, nominators will receive an acknowledgement via email (or if email

SSPA SOUTH

is not available, by mail). If further clarification is required, the nominator will be contacted and will have 10 working days to submit clarification, along with proof of re-notification of property owners, if requested. If the full clarification is not received in writing within 10 working days of receipt of the request, the nomination will be rejected.

SSPA FAST FACT:

Nominators and anyone who wishes
to be on the Speakers List for
Planning Commission public hearings
must sign up to speak by 3:00 p.m.
on the day of the public hearing.
Speakers times are listed on the SSPA
Fast Fact on page 17.

Planning Commission Screening

Nominations determined by Planning Commission staff to have satisfied all applicable submission requirements during the Nomination Submission Period will be forwarded to the community task forces and DPD Planning Division staff for screening. The screening process includes a review of the land uses proposed by each nomination and the development of recommendations by staff and the task forces to either add the nomination to the Comprehensive Plan Amendment Work Program, or end consideration of the nominations. These recommendations will be forwarded to the Planning Commission for a mark-up of the Work Program at a public hearing.

In addition to recommending whether a specific nomination should be added to the Work Program, the Planning Commission will also identify whether those nominations that are added should

be reviewed on an Expedited Track, a Standard Track, or another schedule. Nominations will be reviewed through the Standard Track unless the Planning Commission identifies them to be reviewed through the Expedited Track or another schedule. The Expedited Track is designed for nominations that, for example, do not propose significant land use changes. If a nomination or group of nominations involves a large land area and/or is highly complex, the Planning Commission may recommend that the nominations be combined for review as part of a special study. Afterwards, the Planning Commission recommendation on the revised Comprehensive Plan Amendment Work Program will be presented to the Board of Supervisors as an Action Item, and the Board of Supervisors will take action to adopt a revised Comprehensive Plan Amendment Work Program. The Planning Commission staff will notify nominators of the outcome of the Planning Commission screening.

Work Program Implementation

Once a nomination is screened and formally accepted for review as a part of the Comprehensive Plan Amendment Work Program, DPD staff will prepare a staff report containing impact analyses, such as impacts to public facilities or infrastructure, and recommendations for each nomination. As part of the review, Fairfax County Department of Transportation will coordinate with DPD, VDOT, and the nominator, as needed, to review transportation-related impacts and appropriate mitigation measures. Community task forces appointed by members of the Board of Supervisors will also review the nominations and formulate recommendations. Both task force and staff recommendations will be published and transmitted to the Planning Commission.

Public Hearings and Decision

The Planning Commission will hold public hearings to receive testimony on each nomination. The Planning Commission may support the nomination as submitted, support an alternative of lesser intensity, or retain the adopted Plan recommendation. A nomination may be deferred if the Planning Commission determines that additional information or time will be needed to fully evaluate the proposal or resolve community issues. Only those nominations or alternatives that the Planning Commission votes to support will be forwarded to the Board of Supervisors for additional public hearings and final decision. The Comprehensive Plan will be amended if the Board of Supervisors votes to adopt a proposed change. If the Planning Commission does not support a nomination, nominators may resubmit their nomination during the next SSPA South County cycle, or choose to pursue a different Plan amendment process.

Virginia Department of Transportation (VDOT) Review

In 2006, the Virginia General Assembly approved legislation (Chapter 527 of the 2006 Acts of Assembly) to enhance the coordination of land use and transportation planning. VA. Code §15.2-222.1 was added to state law to expand the Virginia Department of Transportation's (VDOT's) role in the land planning and development review process. As a result, VDOT regulation 24 VAC 30-155, creating Traffic Impact Analysis Regulations, was adopted. Chapter 870 of the 2011 Acts of Assembly was later approved, included necessary revisions to these regulations, but did not affect the Comprehensive Plan amendment review process. The legislation does not affect local government

authority to adopt plans and make decisions on proposed land uses, but rather provides VDOT with the authority to analyze and provide comments to local governments on Comprehensive Plans and rezoning proposals that may have a significant impact. VDOT's findings are considered advisory in nature.

VDOT regulation 24 VAC 30-155 establishes a requirement for a detailed traffic impact analysis, typically prepared by the nominator, (i.e., a VDOT Chapter 870 TIA) for any proposal that is deemed to cause substantial change to the state-controlled highways or substantial impact. Substantial impact is defined as a land use proposal that would add 5,000 or more daily vehicular trips to the statecontrolled roadways, as compared to what would be generated by the adopted Comprehensive Plan recommendations. The determination of need for preparation of a VDOT Chapter 870 TIA and subsequent VDOT review will be made during the Work Program Implementation process. The schedule will allow the nominator to learn the preliminary recommendations of task force and staff before deciding to engage in the VDOT review. When the preliminary recommendations are available, the nominator will be given the option to withdraw the nomination or proceed. The Planning Commission will consider the item when the VDOT review is complete. Nominations that fail to submit the required Chapter 870 analysis to VDOT six months after the requirement is determined will be administratively expired, and no further review will be conducted. Nominators have the option to send a written request to the Planning Commission office to extend the timeline by an additional six months no later than one week prior to the sixmonth deadline.

VDOT shall provide written comments within 90 days of submission receipt or by such later

SSPA SOUTH

deadline as may be agreed to by the parties involved and may require a response and/or resubmittal (or multiple responses/resubmittals). VDOT comments will be considered by staff and forwarded to the Planning Commission and the Board of Supervisors prior to public hearing. More information about the VDOT Traffic Impact Analysis Regulations and the Guidelines for Fee Structure and Review Schedules may be found online at http://www.vdot.virginia.gov/info/traffic_impact_analysis_regulations.asp. The latest TIA Administrative Guidelines (December 2018) can be found at http://www.virginiadot.org/projects/resources/TIA Administrative Guidelines.pdf.

Tracking the Progress of a Nomination

Summary and status information about each nomination will be regularly updated and available on the SSPA section of the DPD website at https://www.fairfaxcounty.gov/planning-development/plan-amendments/sspa. The nominations may be viewed online, at the DPD Planning Division Office, at the Planning Commission office, or at Supervisor District offices. For information about a specific proposal, check the SSPA section of the DPD Website or call the Planner-of-the-Day, Planning Division, DPD, at (703) 324-1380, TTY 711.



III. PARTICIPANTS

The Public

Anyone may submit nominations for proposed amendments to the county's Area Plan volumes of the Comprehensive Plan for the eligible land areas. Any interested party can participate by reviewing submitted nominations, attending task force meetings, reviewing the DPD staff report for each nomination, and providing testimony at public hearings (in person or in writing) to the Planning Commission and the Board of Supervisors.

Subscribers to the "Comprehensive Plan Announcements" email services will receive an email announcing the public hearing schedules and other important dates. In addition, the SSPA public hearings schedule will be posted on the SSPA website and the Planning Commission website (see Section I). The hearings will take place in the Board Auditorium of the Government Center. Members of the public are welcome to attend or watch the live broadcast on Cable Channel 16. To watch, please visit https://www.fairfax-county-government-television/

The public is encouraged to provide written and/or verbal input at the SSPA public hearings. Statements sent by email to the Planning Commission will be accepted until 3:00 p.m. the day of the public hearing and after that time individuals are encouraged to bring hard copies in-person to the hearing (15 copies). Written comments should be sent via fax at (703) 324-3948 or sent via regular mail to the Planning Commission Office, 12000 Government Center Parkway, Suite 552, Fairfax, Virginia 22035.

Letters that arrive after the public hearing date will be added to the public record. The Board Auditorium is equipped with a variety of audiovisual equipment. Slides, maps, graphs, blueprints, photographs, and videos can be presented to the hearing body and the audience. Contact Cable Programming at (703) 324-5930 no later than 4:00 p.m. on the scheduled meeting date to arrange accommodations.

Nominator

The nominator is the person who prepares and submits a proposal to change the Comprehensive Plan. The nominator is the contact person for all matters pertaining to the nomination throughout the process. The nominator may be invited to present the proposal to the task force and may sign up to speak at the public hearings.

Task Force and County Staff

The Braddock, Lee, Mason, Mount Vernon, and Springfield District Supervisors will each form a SSPA task force. The task forces will establish their own procedures for reviewing and making recommendations on SSPA nominations. Copies of SSPA nominations will be provided to the task forces and to the Supervisor's office for each Supervisor District included in the South County SSPA. The task forces will meet during the time periods identified on pages 4 - 5. The timeline and the number of task force meetings will depend on the number of nominations submitted as well as the meeting schedule established by each task force. For information about each task force's membership, meeting schedule, locations and

SSPA SOUTH

agendas, contact the respective District Supervisor offices. (See Section I for contact information). Meeting schedules and agendas also will be posted on the SSPA section of the DPD website at https://www.fairfaxcounty.gov/planning-development/plan-amendments/sspa.

The SSPA task forces will hold public meetings to review the nominations and make advisory recommendations to the Planning Commission during the screening and work program implementation. Interested members of the public may attend the task force meetings. DPD planning staff will participate in task force meetings to present analysis and preliminary recommendations, answer specific questions about a particular nomination or general planning questions, and listen to presentations by nominators and discussions by task force members. The nominator may be invited to make a presentation about the proposal at task force meetings. Staff and the task force may also request additional information, such as a conceptual development plan or layout, to better understand the proposal and how it relates to the surrounding area.

Recommendations from each task force will be forwarded to DPD staff and the Planning Commission and posted to the nomination website two weeks prior to the Commission's public hearings. During the community screening, the task force will make a recommendation on nominations to be added to the work program. During the work program implementation process, each task force and DPD staff will make one of the following recommendations:

- Approval of a nomination, as submitted;
- Approval of a modification (to a lesser intensity) to the original nomination; or,
- Retain the adopted Plan recommendation.

Task force recommendations may be different from staff recommendations. Both will be forwarded to the Planning Commission. The Planning Commission will hold public hearings to receive testimony on each nomination. The Planning Commission may support the nomination as submitted, support an alternative of lesser intensity, or retain the adopted Plan recommendation. A nomination may be deferred if the Planning Commission determines that additional information or time will be needed to fully evaluate the proposal or resolve community issues. Only those nominations or alternatives that the Planning Commission votes to support will be forwarded to the Board of Supervisors for additional public hearings and final decision. The Comprehensive Plan will be amended if the Board of Supervisors votes to adopt a proposed change. If the Planning Commission does not support a nomination, nominators may resubmit their nomination during the next SSPA South County cycle or choose to pursue a different Plan amendment process. The staff reports will be available to the public on the SSPA website (https://www.fairfaxcounty.gov/ planning-development/plan-amendments/sspa) and in a limited supply of print copies. Availability of the staff reports will be announced on the free email subscription service, "Comprehensive Plan Announcements." See Section I for subscription information.

Planning Commission

The Planning Commission, constituted of Board-appointed Fairfax County citizens, has the authority under the Code of Virginia to make recommendations to the Board of Supervisors about amendments to the county's Comprehensive Plan. As previously described, the Planning Commission will conduct a screening of nominations to recommend if a nomination should or should not

be added to the Comprehensive Plan Amendment Work Program.

Planning Commission Public Hearings:

After staff and the task forces review the nominations, the Planning Commission will hold public hearings in the Board Auditorium to receive public comment about the proposed nominations during both the nomination screening and the work program implementation process. At the public hearing, the task forces' recommendations will be presented by the task force chairs; DPD staff will present the staff recommendations; and then the public will be invited to comment.

To speak at a Planning Commission public hearing, call the Planning Commission office at (703) 324-2865, TTY 711 (Virginia Relay), or register online at https://www.fairfaxcounty.gov/planningcommission/. Anyone not on the Speaker's List will have an opportunity (with a shorter time limit) to address the Commission after the registered speakers.

Planning Commission Speaker Presentation Times:

- Nominators 10 Minutes
- Associations registered on the Speakers List - through one representative of a civic, citizens' or homeowners'association or business association. Each group is entitled to only one presentation -10 Minutes
- Individuals registered on the Speakers List - 5 Minutes
- Anyone not registered on the Speakers List - 3 Minutes

After all names on the registered Speakers List have been called, anyone not on the Speakers List will have an opportunity to address the commission. Those who wish to submit written copies of public hearing testimony in-person must provide 15 copies to the Planning Commission office. The public is encouraged to submit public hearing testimony to the Planning Commission office by email prior to 3:00 PM the day of the public hearing, which will be distributed to the planning commissioners. Testimony can be emailed to <u>plancom@fairfaxcounty.gov</u>. After questions and comments from the Commissioners, the Chairman will close the public hearing. Commission action on SSPA items will not be taken until the scheduled mark-up sessions.

Planning Commission Mark-up:

The Planning Commission will take action on individual SSPA nominations at a mark-up session. The mark-up session is open to the public and televised on Cable Channel 16. However, public testimony is not permitted. During the screening process, nominations that receive approval to be added to the Work Program go forward to the Board of Supervisors on a revised work program as an action item for consideration at a public hearing. During the Work Program implementation, nominations also may be recommended for deferral. Nominations that are not supported by the Planning Commission will no longer be considered during the SSPA process and will not be subject to further review.

For information about the Planning Commission mark-up date, subscribe to "Comprehensive Plan Announcements," call the Planning Commission office at (703) 324-2865, TTY 711 (Virginia Relay) or visit the Planning Commission or SSPA websites (See Section I for additional information)



Board of Supervisors

During the screening process, the Planning Commission recommendation on the revised Comprehensive Plan Amendment Work Program will be presented to the Board of Supervisors as an Action Item (no public hearing), and the Board of Supervisors will take action to adopt a revised Comprehensive Plan Amendment Work Program.

During the Work Program implementation, the Board of Supervisors will hold public hearings on those nominations recommended for approval by the Planning Commission.

SSPA FAST FACT:

A speaker at the Board of Supervisors public hearing will have 3 minutes to make a presentation if they are speaking on their own behalf, and 5 minutes if they are representing an organization or association.

Nominators will have 10 minutes.

The public hearing schedule will be available in the Weekly Agenda (see Section I) or on the DPD website. The public hearing(s) are typically combined with a mark-up session, which means that decisions are usually made the same evening as the public hearing. When the Board votes to approve a nomination (or a modification to the original nomination), that decision constitutes an adopted amendment to the Fairfax County Comprehensive Plan. At the public hearing, the Chairman will call for the presentation and staff and task force recommendations. The Chairman will then call for public testimony. Persons will be recognized in the order in which their names

appear on the Speakers List. To speak at a Board of Supervisors SSPA public hearing, call the Clerk to the Board within the Department of Clerk Services at (703) 324-3151, TTY 711 (Virginia Relay). Speakers can also register on-line in advance at https://www.fairfaxcounty.gov/bosclerk/speakersform. After all names have been called, anyone not on the Speakers List will have an opportunity to address the Board of Supervisors. To submit written copies of public hearing testimony, provide 14 copies to the Clerk. The public is encouraged to submit public hearing testimony to the Clerk to the Board of Supervisors office by email, which will be distributed to the Board members. Testimony can be emailed to ClerktotheBOS@fairfaxcounty. gov. Additional information on the procedures for public hearings can be viewed at https://www. fairfaxcounty.gov/bosclerk/speakers-form. After questions and comments from the Supervisors, the Chairman will close the public hearing. The Board of Supervisors will then take one of the following actions on the SSPA nominations:

- Approve the nomination;
- Approve a modification to the nomination (to a lesser intensity);
- Retain the adopted Plan recommendation;
- Defer decision for future consideration.

Based on the final actions taken by the Board of Supervisors, the text and/or maps of the county's Comprehensive Plan will be modified to reflect all approved amendments. As the elected governing body of Fairfax County, the Board of Supervisors makes final decisions about amendments to the Comprehensive Plan.

IV. PREPARING A NOMINATION

Submission

The nomination submission period is September 3, 2019 through December 3, 2019. Nominations must be postmarked no later than December 3 2019, or hand-delivered to the Fairfax County Planning Commission office, 12000 Government Center Parkway, Suite 552, Fairfax, Virginia 22035 by 4:30 p.m. local time, on that same date. The Planning Commission office will not accept hand-delivered nominations after 4:30 p.m. on December 3, 2019. An online Nomination Form is available on the SSPA website at https://www.fairfaxcounty.gov/planning-development/plan-amendments/sspa. Nominators can also download a fillable PDF form and submit it via email to plancom@fairfaxcounty.gov by December 3, 2019.

Early submission of nominations is encouraged to allow time for staff to determine whether the nomination is complete and has satisfied the procedural guidelines. If you have questions about the submission requirements, call the staff of the Planning Commission office within the Department of Clerk Services at (703) 324-2865, TTY 711 (Virginia Relay). The Planning Commission office is open weekdays between 8:00 a.m. and 4:30 p.m.

During the submission period, DPD staff will be available to answer questions about preparing nominations. Call the Planning Division, DPD at (703) 324-1380, TTY 711 and tell the receptionist that you wish to speak to a planner about a SSPA nomination. If you wish to meet with a planner, you may schedule an appointment.

Withdrawal

Nominations may be withdrawn until 4:30 p.m. on November 2, 2020 for the Expedited Track and by March 1, 2021 for the Standard Track, following the conclusion of the Task Force review by a written request from the nominator to the Planning Commission Office. After the withdrawal deadline, requests for withdrawals can only be accepted by formal vote of the Planning Commission.

Preparing the Nomination Package

To prepare a nomination package, the following steps must be followed:

Identifying the Subject Property of Your Nomination:

The purpose of the SSPA process is to review proposed changes to the land use recommendations found in the Area Plans and on the Comprehensive Land Use Plan Map. A nomination may include a land area consisting of one parcel or many parcels, depending upon the land area that the nominator wishes to propose for re-planning. The planning process does not require that the nominator own or have a contract to purchase the property that is the subject of the nomination.

The nominator should look for a logical planning area, i.e., the land area that could reasonably be planned for the type of use and intensity or density being proposed. The nominator should choose a land area that reflects sound land use planning principles and avoids spot planning (replanning



individual properties in a way that is inconsistent with the surrounding area).

Completing the Nomination: The following instructions give direction for filling out the nomination form which is found at the end of this booklet and online at https://www.fairfaxcounty.gov/planning-development/plan-amendments/sspa. Each part of the instructions corresponds to the nomination form. Failure to provide all requested information will result in rejection of the nomination.

PART 1: NOMINATOR/AGENT INFORMATION

A nominator can be the owner of the specific property being nominated or the designated agent/ attorney, or any other interested party. The person designated as the nominator becomes the point of contact for all questions, requests for information or mailings related to the nomination.

Name: List the name of the nominator (only one person). Any group (such as a civic association) wishing to submit a nomination should designate one person as the nominator and explain that individual's relationship to the group making the nomination. Example: Jonas Weal, President of the XYZ Civic Association

Daytime Telephone, **Email and Address:** Provide the daytime telephone number, email address and mailing address of the nominator.

Signature Line for Nominator: The nominator must sign his or her name on the line provided. A representative, such as an agent, who will be the nominator, must sign on the line. Any representative of a business entity must sign and state the relationship. The person authorized

as the agent will become the point of contact if questions about the nomination arise. If there is one authorized agent but many property owners, make sure that you attach an additional page with the signatures of all property owners who have agreed to the nomination and to be represented by the agent is attached.

Signature Line for Owner(s): If the nominator owns the nominated property or is an authorized representative of a business that owns the property, he or she must sign on the signature line. Additional page(s) should be attached as needed that contain the signatures of all the owners who are parties to this nomination. Any authorized representative of a business entity must include that information with his or her signature. The property owners whose signatures do not appear on this nomination must receive a certified letter notifying them of the nomination, as explained below. If the nominator is not the owner, this line should be marked with an "N/A" for not applicable.

PART 2: GENERAL INFORMATION

This section asks for information about the subject property or area of the nomination.

Supervisor District(s): List the Supervisor
District(s) for the nominated property. The five
districts included in the South County SSPA
Process are Braddock, Lee, Mason, Mount
Vernon, and Springfield Districts. The Supervisor
District may be identified by searching the subject
parcel(s) on the JADE web application https://www.fairfaxcounty.gov/geoapps/jade. Maps of
the Supervisor Districts are available at GIS and
Mapping Services on the first floor (lower level) of
the Government Center Building, on the Fairfax
County website at https://www.fairfaxcounty.gov/maps/, or at Fairfax County library desks.

Total number of parcels: Count the actual number of parcels being nominated. Parcel numbers may not be sequential so do not assume that a tract of land containing parcel 7 and parcel 12 automatically contains six parcels.

Total aggregate size of all nominated parcels in acres and square feet: Compute the total size of the nomination area. Information on the size (acreage and/or square feet) of individual parcels may be obtained from the JADE web application https://www.fairfaxcounty.gov/geoapps/jade. One acre = 43,560 square feet.

Nominations for Neighborhood Consolidation and Redevelopment: On the nomination form, check the appropriate box indicating whether the nomination proposes a neighborhood consolidation to re-plan an existing neighborhood for a different density or for a different use. If your proposal involves consolidation of an existing neighborhood for redevelopment, a petition of support bearing the signatures of at least 75 percent or more of the property owners that at a minimum accounts for 75 percent of the land area being proposed for re-planning must be attached. See the Policy Plan, Land Use Appendix 8, in the Comprehensive Plan on the Web (https://www. fairfaxcounty.gov/planning-development/sites/ planning-development/files/assets/compplan/ policy/landuse.pdf). Those owners who do not sign the petition of support must be notified of the nomination by certified mail.

Follow the instructions for sending notification letters found in the following section entitled "PART 3: PROPERTY INFORMATION." If you have any questions about the submission requirements, contact Planning Division/DPD and ask to speak to one of the SSPA planners at (703) 324-1380, TTY 711.

PART 3: PROPERTY INFORMATION

The nominator must provide written notice by certified mail to all owners of the nominated property if the nominator does not own the nominated property or if all owners of the nominated area have not provided their signatures as stipulated in Part 1.

Tax Map Parcel numbers: Provide the complete Tax Map reference number for each parcel of land included in the nomination. This number acts as the unique identifier for each parcel in the county. This number can be found on the JADE web application https://www.fairfaxcounty.gov/ geoapps/jade and search by street address. The property identification maps are available on the Fairfax County website using the Digital Map Viewer, https://www.fairfaxcounty.gov/gisapps/ <u>DMV/Default.aspx</u> or available for purchase at GIS and Mapping Services at the Fairfax County Government Center (See Section I for the address and telephone number). There are three components to the Tax Map numbering system: sheet number; block or subdivision number; and parcel number. An example of a complete Tax Map Parcel number is 45-2 ((3)) 4A. In this example, 45-2 is the sheet number, ((3)) represents the subdivision number and 4A is the parcel number.

Street Address of each nominated parcel: Provide the street address, if an address is assigned, for every parcel of land being nominated for a Plan amendment. If a parcel is vacant, please note "no address assigned." The JADE web application provides a variety of information about every parcel in the county, including street address, acreage, tax map number, ownership, and more. Go to https://www.fairfaxcounty.gov/geoapps/jade and click on the link to the real estate assessment site for parcel information.

SSPA SOUTH

Name & Address of Owner: List the names and addresses of all owners of the nomination property who have not provided their signatures in Part 1. If necessary, attach a separate page listing the name and address of each owner. These are the property owners whom the nominator must advise in writing of the nomination. The notification letter(s) must be sent by certified mail before the nomination is submitted to the Planning Commission Office.

SSPA FAST FACT:

Tax Map Parcel numbers, acreage, ownership and other information about the property can be found on the JADE web application (https://www.fairfaxcounty.gov/geoapps/jade).

A sample notification letter and map are provided on page 23. The nominator must send a letter similar to the sample by certified mail to all owners of each parcel included in the nomination who have not signed the nomination under Part 1 of the Nomination Form. Certified receipt mail forms (US Postal Form 3800) are available at any branch of the United States Postal Service.

Names and mailing addresses should be taken from the current real estate tax assessment records maintained by the DTA on the second floor (Suite 223) of the Fairfax County Government Center building. This information is also available by calling (703) 222-8234, TTY 711 and online at https://www.fairfaxcounty.gov/taxes/.

Postmarked Certified Mail Receipt Number: List the certified mail receipt number(s) for each letter sent to the owner(s) of the subject property. Attach additional pages as needed.

The nominator must inform the subject property owner(s) of the nomination by certified mail. The letter must contain the following information:

- 1. Map and description of the nominated property (or properties) location or area.
- 2. Description of the existing Comprehensive Plan recommendation.
- 3. Description of the proposed Comprehensive Plan recommendation.
- 4. Description of the proposed development.
- 5. Telephone number and address of the nominator.
- 6. SSPA website address: https://www.fairfaxcounty.gov/planning-development/plan-amendments/sspa
- 7. Planning Commission Office telephone number, which is (703) 324-2865.

The notification letter(s) must be postmarked the same day or prior to submitting the nomination to the Planning Commission Office. A copy of each letter, map and the original or copies of all postmarked certified receipt(s) must be attached to the nomination.

Failure to comply with all the notification requirements will cause the nomination to be rejected. If you have questions about this part of the SSPA process, contact the Planning Commission Office at (703) 324-2865, TTY 711 (Virginia Relay).

Sample Notification Letter

September 3, 2019 By Certified Mail

John and Maria Property Owner Street Address City, State, and Zip Code

Dear Mr. and Mrs. Property Owner:

You are listed in the records of Fairfax County, Virginia as the owner(s) of the property described below. The purpose of this letter is to notify you that I will soon be nominating your property, under the 2019 - 2020 South County Site-Specific Plan Amendment Process, to the Fairfax County Planning Commission for a possible amendment of its land use plan designation.

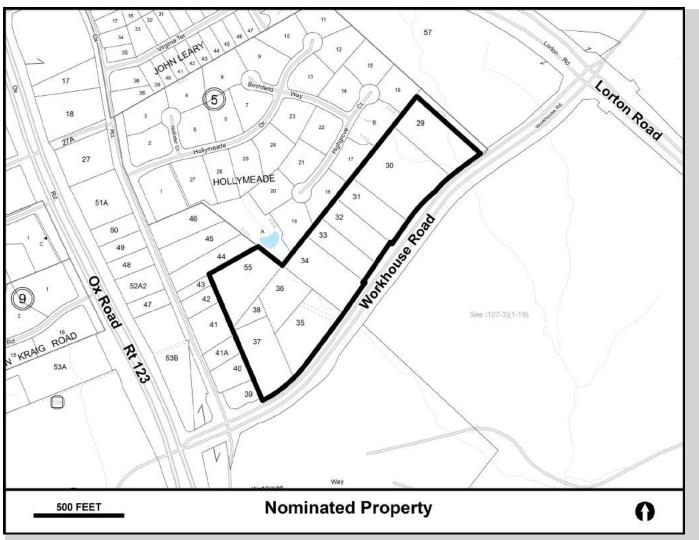
Property Address: Fax Map Number: Supervisor District:	
The current Comprehensive Plan recommendation for your property is	
I am proposing that the Plan be amended to	
(Example: The proposed Plan recommendation consists of an office use at a 0.5 FA	\mathbb{R}

Any comments or questions you have about this specific nomination should be directed to me at: (Address & Telephone Number). If you have questions about this process, contact the Planning Commission office at 703-324-2865 or at 12000 Government Center Parkway, Suite 552, Fairfax, VA 22035. Information regarding the status of the nomination and the Site-Specific Plan Amendment process may be viewed at the SSPA website at www.fairfaxcounty.gov/planning-development/plan-amendments/sspa.

Sincerely Josephine Nominator

Attachment: Map





PART 4: CURRENT AND PROPOSED COMPREHENSIVE PLAN RECOMMENDATIONS AND ZONING DESIGNATIONS

Current Comprehensive Plan Recommendation for nominated property: This section requires the nominator to identify the current Comprehensive Plan recommendation for the land included in the nomination. The nominator may attach separate

pages with the current Plan text (if applicable) printed from the Comprehensive Plan found on the DPD website at https://www.fairfaxcounty-gov/planning-development/fairfax-county-comprehensive-plan. If the nominator does not have access to the Internet or wishes to confirm the Plan citation, call the Planner-of-the-Day in the Planning Division/DPD at (703) 324-1380 (See Section I for details).

Current Plan Map Recommendation: Look at the Comprehensive Plan Map at https://www.fairfaxcounty.gov/planning-development/comprehensive-plan/maps to determine which category applies to the nominated property. (Example: Residential uses at 8 - 12 dwelling units per acre (du/ac)). If more than one category applies to the subject property, indicate the specific parcel numbers next to the appropriate Plan category. Call or visit the DPD/Planning Division Planner-of-the- Day for assistance (see Section I). The Interactive Comprehensive Plan Map Tool also provides information about the Plan Map recommendations with a search by address field.

SSPA FAST FACT:

Floor Area Ratio (FAR) is used to express the amount of development intensity on a specific parcel or group of parcels. FAR is calculated by dividing the total square footage of all buildings on a site by the square footage of the site. For example, a 15,000 square foot building on a 10,000 square foot lot would have 1.5 FAR [15,000 sf / 10,000 sf = 1.5 FAR].

Current Zoning District: Look at the Official Zoning Map to determine the zoning district(s) of the nominated properties. Zoning maps are available on the Fairfax County website through the JADE web application (https://www.fairfaxcounty.gov/geoapps/jade) or by using the Digital Map Viewer, https://www.fairfaxcounty.gov/gisapps/DMV/Default.aspx. Individual zoning map pages are also available for purchase from GIS and Mapping Services, located on the first floor (lower level) of the Government Center.

Proposed Comprehensive Plan Recommendation:

Indicate which residential and/or non-residential uses are proposed. In addition, provide a description of what the proposed area would look like if it were to develop according to the proposed Plan changes. Provide as much detail as possible. This description will assist staff and the Task Force in understanding the proposed nomination and may also help to complete the rest of the nomination form. It is important to note that the nomination as submitted is the proposal that will be presented to the Task Force and will be the subject of their consideration and vote.

Residential Use Proposals: If residential use is proposed, be sure to circle only one of the density ranges and provide the unit type and the number of units as listed in the chart on the nomination form:

Residential Land Use Category Density Ranges

	•	
.12 du/ac	2 - 3 du/ac	8 - 12 du/ac
.25 du/ac	3 - 4 du/ac	12 - 16 du/ac
.5 - 1 du/ac	4 - 5 du/ac	16 - 20 du/ac
1 - 2 du/ac	5 - 8 du/ac	20+ du/ac*

^{*}Note: If you are proposing residential density above 20 du/ac, you must specify a 10-unit range such as 20-30 du/ac or 30-40 du/ac.

Non-residential or Mixed Use Proposals

If non-residential uses or mixed-use are proposed, a proposed maximum intensity in terms of floor area ratio (FAR) must be provided.

Office Retail & Other Industrial Mixed Use Private Recreation/Private Open Space Institutional

If you are proposing Mixed Use, the percentage, intensity/density, and square footage of the different types of uses in the mix must be specified.

SSPA SOUTH

Example: Mixed Use at 1.0 FAR with 40% office use, 30% retail use and 30% multifamily residential use. For residential use, provide the approximate number of dwelling units, type of units (such as single family attached or multifamily units), and total square footage per unit type proposed. For example, if you are proposing a mix of multifamily and single family attached units, give approximate numbers of each unit type, such as 300 multifamily units and 100 single-family attached units. These numbers are necessary for analysis to evaluate impacts on transportation, schools and parks.

PART 5: MAP OF SUBJECT PROPERTY

The nominator must attach a current Property Map (Cadastral Map) outlining the subject` property of the nomination to the nomination form and with the notification letter(s) that are sent to the property owners who have not signed the nomination form. Property Maps (Cadastral Maps) are available without a fee on the Fairfax County website using the Digital Map Viewer, https://www.fairfaxcounty.gov/gisapps/DMV/Default.aspx. Individual Property Map (Cadastral Map) pages also are available for purchase from GIS and Mapping Services, located on the first floor (lower level) of the Government Center.

The map must not be larger than $8\frac{1}{2}$ x 11 inches and the subject property must be outlined in black ink. Be sure to cross-check the map with Part 3 of the nomination form to ensure that all parcels have been outlined. Maps marked with highlighters or colored pens will not be accepted. The colors may not reproduce when the nominations are photocopied in black and white.



PART 6: JUSTIFICATION

The nominator must indicate why the nomination meets one or more of the justification criteria for inclusion in the SSPA process. Check the appropriate box and provide an explanation of how the nomination satisfies that criterion. For instance, if you indicate that the proposal would advance major policy objectives indicate which objectives and specifically how the proposal meets them. Discuss the deficiencies of the current Plan in meeting Plan objectives. Up to a total of two additional pages of justification per nomination may be attached. Failure to adequately respond to these questions will be cause for the nomination not to be accepted by the Planning Commission for further consideration in the SSPA process.

Listed below are criteria that can be used to explain the merits:

- Addresses an emerging community concern;
- Better implements the Concept for Future Development, and is not contrary to longstanding policies established in the Concept for Future Development;
- Advance major policy objectives such as:
 - Environmental protection;
 - Revitalization of designated areas;
 - Economic development;
 - Preserving open space;
 - Affordable housing; and/or
 - Balancing transportation infrastructure and public facilities with growth and development.
- Respond to actions by others, such as Federal, State or adjacent jurisdictions;
- Reflect implementation of Comprehensive Plan Guidance;
- Respond to or incorporate research derived from technical planning or transportation studies.

CHECKLIST FOR NOMINATOR

The following checklist is provided for the convenience of the nominator to ensure that the nomination is complete and ready for submission. The parts referenced below are the sections of the nomination form.

- \square 1. Completed official nomination form;
- □ **2.** Copy of the notification letter and map sent by certified mail to each of the property owner(s), if different than the nominator (Part 3);
- ☐ **3.** Original and/or copies of the postmarked certified mail receipt(s) sent to property owners, if different from the nominator (Part 3 and Property Information Table found at end of the nomination form);
- ☐ **4.** Completed current and proposed Plan designation, including the mixed use table and/or residential land use table, if applicable (Part 4);
- \Box **5.** 8½ x 11 inch Tax Map with nomination area outlined in black ink (Part 5);
- ☐ **6.** Additional page(s) (not more than two) of justification for proposed Plan change (Part 6);
- ☐ 7. Neighborhood petition, only if nominator proposes a neighborhood consolidation.







FAIRFAX COUNTY, VIRGINIA 2019 - 2020 SOUTH COUNTY SITE SPECIFIC PLAN AMENDMENT PROCESS NOMINATION TO AMEND THE COMPREHENSIVE PLAN

TYPE OR PRINT RESPONSES IN BLACK INK

Complete all information requested on this form to submit a 2019 - 2020 South County SSPA Nomination to amend the Comprehensive Plan within the Mount Vernon, Lee, Braddock, Springfield, and Mason Districts. Incomplete forms will not be accepted for review and will be returned to the nominator. Staff reserves the right to correct errors in street address, tax map number, acreage or current Plan designation and may contact the nominator for clarification before acceptance. Be sure to attach required map and original certified mail receipts as proof of property owner notification.

THIS BOX FOR STAFF USE ON

nominator for clarification <u>before acceptance</u> . Be sure to attended of property owner notification.	tach required map and original certified mail receipts as THIS BOX FOR STAFF USE ONLY
	Date Received:
	Date Accepted:
	Planning District:
	Special Area:
1. NOMINATOR/AGENT INFORMATION	
Name:	Daytime Phone:
Address:	
Nominator E-mail Address:	
Signature of Nominator (NOTE: There can be only or	one nominator per nomination):
Signature of Owner(s) if applicable: (NOTE: Attack nominated parcel must either sign the nomination or	
an attached page:	state the relationship to that organization below or on
2. GENERAL INFORMATION	
Check appropriate Lee Mason supervisor district:	Braddock Mount Vernon Springfield
Total number of parcels nominated:	
Total aggregate size of all nominated parcels (in acre	es and square feet): acres sq. ft.

NOMINATION FORM, continued
Is the nomination a Neighborhood Consolidation Proposal: Yes No (See page 21 of the Guide to the SSPA for more information. Nominations for neighborhood consolidation will need to attach a petition bearing the signatures of 75 percent or more of the owners and must at a minimum account for 75 percent of the land area being proposed for replanning.)
Are you aware that you may need to complete an additional transportation analysis that would be reviewed by VDOT, if the land use proposal is deemed to cause substantial change to the state-controlled highways, or has substantial impact, defined as a proposal that would generate more than 5,000 or more daily vehicular trips to the state-controlled highways as compared to what would be generated by the adopted Comprehensive Plan recommendations? Visit http://www.vdot.virginia.gov/info/traffic_impact_analysis_regulations.asp for more information. (See pages 13-14 of the Guide to the SSPA for more information.)
3. PROPERTY INFORMATION – Attach either the Property Information Table found at the end of this application form or a separate 8 ½ x 11 page (landscape format) identifying all the nominated parcels utilizing the format as shown in the Table found at the end of this application.
All subject property owners must be sent written notice of the nomination by certified mail unless their signature(s) appears in Part 1.
IMPORTANT NOTE: Any nomination submitted without originals or copies of all the postmarked certified mail receipt(s) and copies of each notification letter and map will not be accepted.
4. CURRENT AND PROPOSED COMPREHENSIVE PLAN RECOMMENDATION AND ZONING DESIGNATION See Section IV, #4, of the SSPA Guide for instructions.
a. Current Comprehensive Plan text for nominated property: Use the Plan on the Web (www.fairfaxcounty.gov/planning-development/fairfax-county-comprehensive-plan) for the citation.
b. Current Plan Map (<u>www.fairfaxcounty.gov/planning-development/comprehensive-plan/maps</u>)
Designation:
c. Current Zoning Designation (https://www.fairfaxcounty.gov/geoapps/jade).



d. Proposed Comprehensive Plan Designation including land use type (e.g. residential, non-residential, and mixed uses), intensity (Floor Area Ratio - FAR), and density (dwelling units per acre - du/ac) as applicable.

e. Describe what development under the new Plan would look like. (What uses? Type of buildings? Building heights? Surface or structured parking? Typical unit size?

f. RESIDENTIAL PROPOSALS: Select the appropriate density range proposed and complete the Residential Unit Type table.

Residential Land Use Catego	ries
Categories expressed in dwelling units	Number of
per acre (du/ac)	Units
.12 du/ac (5-10 acre lots)	
.25 du/ac (2-5 acre lots)	
.5 – 1 du/ac (1 – 2 acre lots)	
1 – 2 du/ac	
2 – 3 du/ac	
3 – 4 du/ac	
4 – 5 du/ac	
5 – 8 du/ac	
8 – 12 du/ac	
12 – 16 du/ac	
16 – 20 du/ac	
20 + du/ac**	
** If you are proposing residential density	ias aboua 20

^{**} If you are proposing residential densities above 20 du/ac, you must specify a range such as 20-30 du/ac or 30 -40 du/ac.

Residenti	al Unit Typ	oes	
Unit Type	Number	Unit	Total
	of Units	Size	Square
		(sq. ft.)	Feet
Single Family Detached			
Townhouse			
Low-Rise Multifamily			
(1-4 stories)			
Mid-Rise Multifamily			
(5-8 stories)			
High-Rise Multifamily			
(9+ stories)			
TOTAL:			·

g. NON-RESIDENTIAL or MIXED-USE PROPO	OSALS: Check the p	proposed use(s):	
Office Retail Institutional & Other	Private Recreation/ Open Space	Industrial Residential, as part of Mixed-U (specify uses in table)	se
Total Floor Area Ratio (FAR) Proposed:	Total Gross	s Square Feet:	

NOMINATION FORM, continued

Categories	Percent of Total FAR	Square Feet
Office		
Retail & Other Uses		
Institutional		
Private Recreation/Open Space		
Industrial		
Residential*		
TOTAL	100%	

^{*}If residential is a component of a mixed-use proposal, please provide the approximate number and size of each type of dwelling unit proposed in the previous Residential Unit Type table (Section f.) based on the approximate square footage.

5. MAP OF SUBJECT PROPERTY

Attach a Property Map (property maps may be accessed using the online Digital Map Viewer application at https://www.fairfaxcounty.gov/gisapps/DMV/Default.aspx) clearly outlining in black ink the subject property of the proposed Plan amendment. The map must be no larger than 8 1/2 x 11 inches and clearly legible. Maps in color will not be accepted.

6. JUSTIFICATION

Check the appropriate box and attach a written	justification that	t explains why you	r nomination	should be
considered, based on the guidelines below (two	o-page limit).			

2011310	onsidered, based on the guidelines below (two-page inint).					
	Addresses an emerging community concern(s);					
	Better implements the Concept for Future Development, and is not contrary to long-standing policies established in the Concept for Future Development;					
	Advances major policy objectives:					
	Responds to actions by others, such as Federal, State, or adjacent jurisdictions;					
	Reflects implementation of Comprehensive Plan guidance;					
	Responds to or incorporates research derived from technical planning or transportation studies.					

All completed nomination forms must be submitted between 8:00 a.m. on September 3, 2019 and 4:30 p.m. December 3, 2019 to:

Fairfax County Planning Commission Office https://www.fairfaxcounty.gov/planningcommission/ Government Center Building, Suite 552 12000 Government Center Parkway Fairfax, Virginia 22035-5505

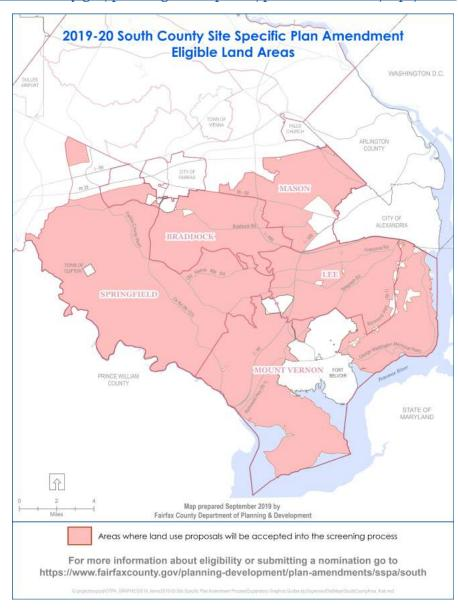
NOMINATION FORM, continued

PROPERTY INFORMATION TABLE All subject property owners must be sent written notice of the nomination by certified mail unless their signature appears in Part 1 of this application. If you are required to notify more than one property owner, you must provide all the information requested below.	IMPORTANT NOTE: Any nomination submitted without originals or copies of all the postmarked certified mail recipient(s) and copies of each notification letter and map will not be accepted.	Signature of owner or Certified Receipt Number				
		Parcel size in acres				
		Mailing Address of Owner				
		Street Address of Parcel				
		Name of Property Owner				
All subject prop	IMPORTANT	Tax Map Number				

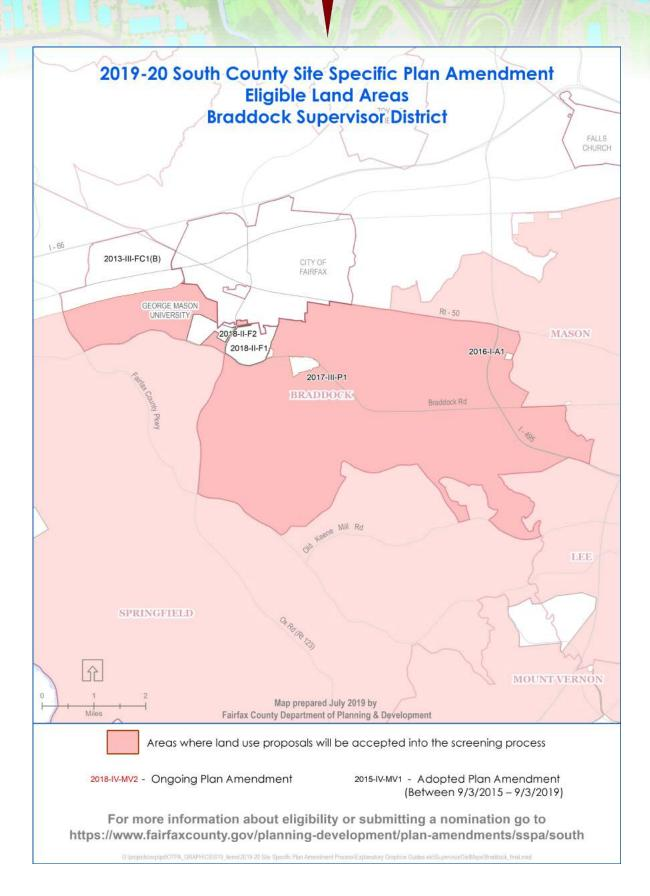
VI. ELIGIBILITY MAPS

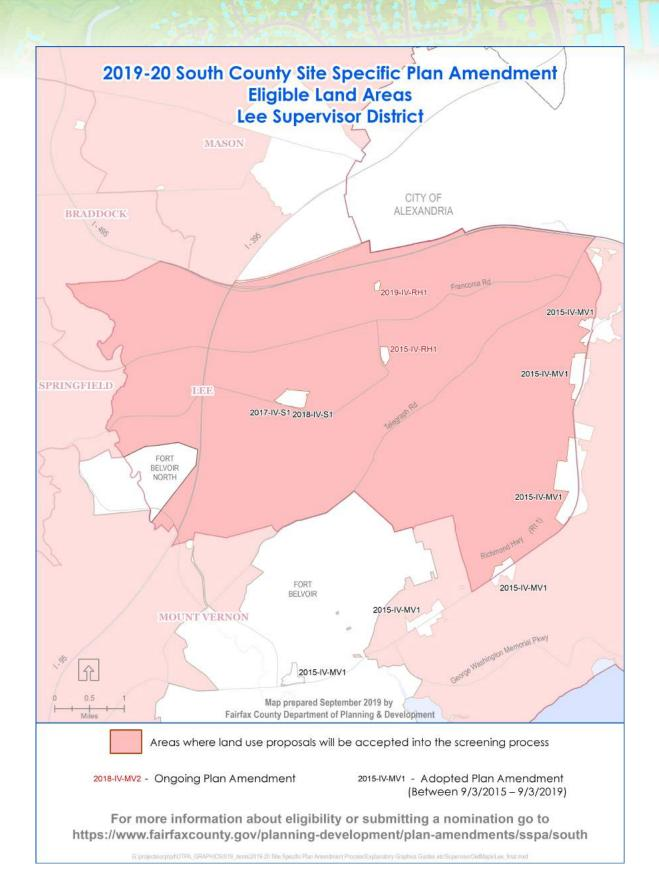
Eligible Areas

The maps in this section depict the areas within the Supervisor Districts that are eligible for nominations during 2019 - 2020 South County Site-Specific Plan Amendment cycle: Braddock, Lee, Mason, Mount Vernon, and Springfield. An interactive map depicting areas that meet the eligibility criteria listed on page 9 and can be nominated in the 2019 - 2020 South County Site-Specific Plan Amendment cycle is available at https://www.fairfaxcounty.gov/planning-development/plan-amendments/sspa/south.

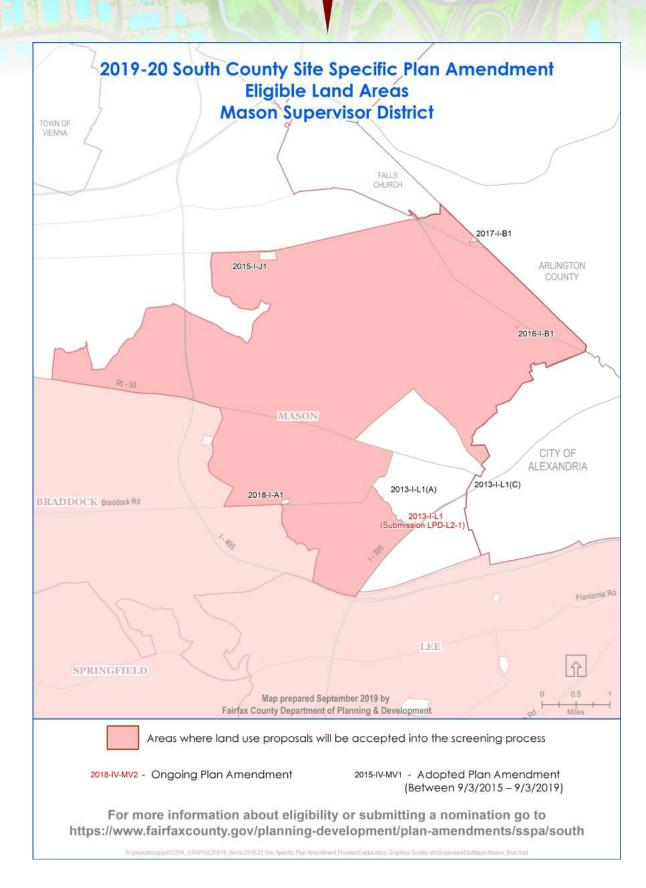


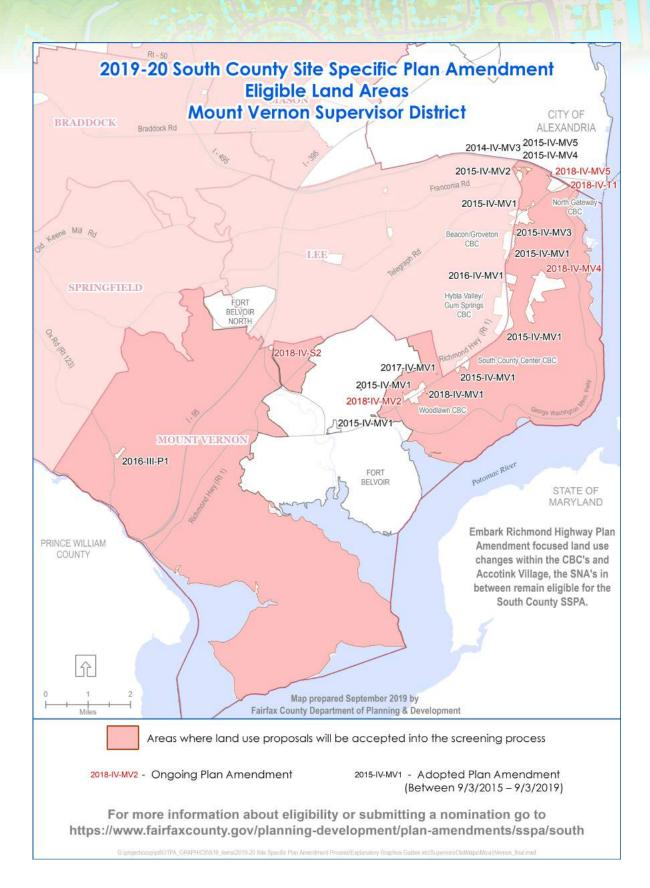




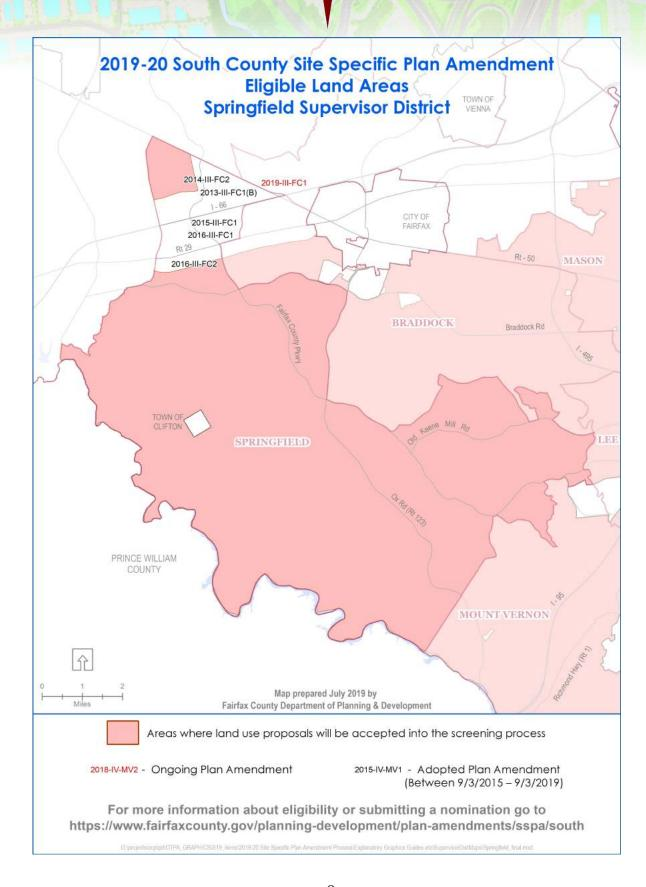














THIS PAGE IS INTENTIONALLY BLANK

