SULLY DISTRICT 2021 PAVING & RESTRIPING

Virtual Public Information Meeting
March 24, 2021 7.00 pm



Presenters: Nicole Wynands, FCDOT Steve Welch, VDOT











AGENDA

- Proposed Striping Modifications
- > Summary
- > Q&A













Sully District Proposed Striping Modifications













FAIRFAX COUNTY COMPREHENSIVE PLAN

- > Seeks to improve traffic safety and provide transportation options to people around the County
- ➤ <u>Bicycle Network Plan</u>: Establishes key bike route network and suggests type of bicycle facility
- ➤ Safer/more comfortable facility type can be implemented if space allows
- > Routes can be added to connect destinations/origins to the bike network
- ➤ Implementation Options (if no road widening needed):
 - Capital Projects (\$\$\$)
 - ➤ Through Paving & Restriping Process (\$)



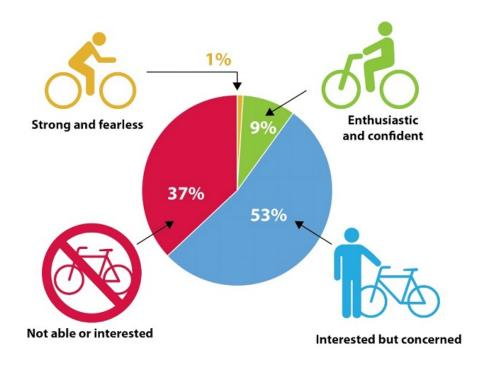








TYPES OF BICYCLE RIDERS IN FAIRFAX COUNTY













TYPES OF BICYCLE FACILITIES IN FAIRFAX COUNTY



Shared lane markings indicate a shared travel lane for bicycles and cars.




Motorists may legally cross the double yellow line in order to safely pass a person riding a bicycle, as long as the oncoming lane is clear.



STANDARD BIKE LANE

Bike lanes give bicycles and cars their own spaces, making it safer to pass legally.



BUFFERED BIKE LANE

Buffered bike lanes provide additional space between bicycles and cars. The extra space makes both cycling and driving more comfortable.











BENEFITS OF BICYCLE INFRASTRUCTURE











THE TRAFFIC CALMING EFFECT

Annandale Road

BEFORE



Speeding Concerns

AFTER



Top speeds virtually eliminated



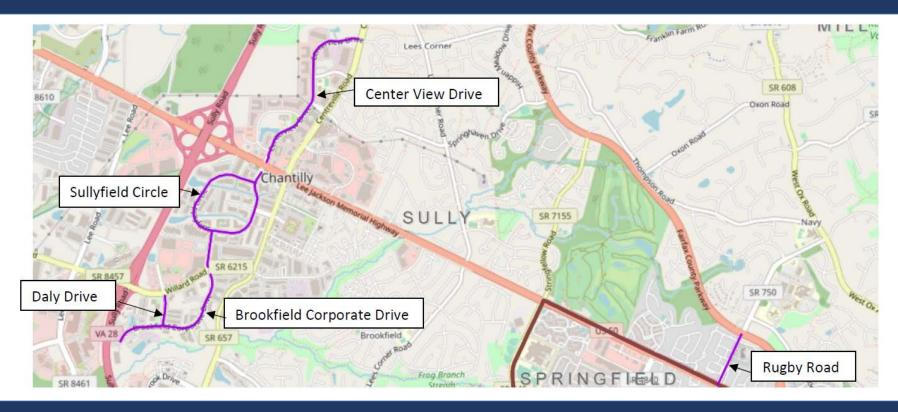








SULLY DISTRICT RESTRIPING PROJECTS














BROOKFIELD CORPORATE DRIVE - EXISTING

- > From Sullyfield Circle to end of road
- > Two travel lanes
- > Sections of sidewalk on both sides
- ➤ On-street parking on both sides
- ➤ No on-street bike facilities













BROOKFIELD CORPORATE DRIVE - PROPOSED

- > From Sullyfield Circle to end of road
- ➤ Add bike lanes














CENTERVIEW DRIVE - EXISTING

- ➤ Between Lee Jackson Memorial Highway and Lowe Street
- > Two travel lanes
- > Center turn lane
- > Sidewalk on both sides













CENTERVIEW DRIVE - PROPOSED

- ➤ Between Lee Jackson Memorial Highway and Lowe Street
- > Two travel lanes
- ➤ Bike lanes
- Center turn lane or buffered bike lanes in wider sections













DALY DRIVE - EXISTING

- ➤ Between Willard Road and Brookfield Corporate

 Drive
- > Two travel lanes
- > Sidewalks on both sides
- On-street parking on both sides
- ➤ No bike facilities













DALY DRIVE - PROPOSED

- ➤ Between Willard Road and Brookfield Corporate Drive
- > Add center line
- ➤ Add bike lanes













RUGBY ROAD - EXISTING

- ➤ Between Lee Jackson Memorial Highway and Fairfax County Parkway
- > Four travel lanes, with median
- > Sidewalk or trail on both sides
- ➤ No bike facilities













RUGBY ROAD - PROPOSED

- ➤ Between Lee Jackson Memorial Highway and Fairfax County Parkway
- ➤ Convert underutilized outside travel lanes to buffered bike lanes














SULLYFIELD CIRCLE - EXISTING

- ➤ From Lee Jackson Memorial Highway to Sullyfield Circle
- > Two travel lanes
- > Sidewalk on both sides
- On-street parking on both sides
- ➤ No bike facilities













SULLYFIELD CIRCLE - PROPOSED

- ➤ From Lee Jackson Memorial Highway to Sullyfield Circle
- ➤ Add bike lanes
- > Existing on-street parking will be maintained













PEDESTRIAN SAFETY

Opportunity to review

- ➤ Study busy pedestrian crossing locations without crosswalk markings
- ➤ Upgrade existing crosswalk striping
- ➤ Evaluate for signage and other safety improvements













COMMUNITY FEEDBACK

➤ Paving-related comments (e.g., drainage issues, missing signage, signal repair, walkway repair and sight distance issues due to vegetation overgrowth) should be submitted through the myVDOT portal: https://my.vdot.virginia.gov/. If you would like to request road repairs, please follow the "I need a road repaired" link on the VDOT portal or call 1-800-FOR-ROAD (1-800-367-7623).

Unfortunately, no additional roads can be added to the preliminary 2021 paving schedule at this point.

> Striping-related comments (e.g., marked parking lanes, crosswalks, and/or sight distance issues due to parked vehicles) can be submitted <u>electronically</u> to FCDOT.

Comments due by April 7, 2021











QUESTIONS/COMMENTS

Website:

https://www.fairfaxcounty.gov/transportation/2021-paving-and-restriping/sully/feedback

- Email: <u>ActiveFairfax@fairfaxcounty.gov</u>
- Send comments/questions by mail to: Fairfax County Department of Transportation, Active Transportation Program, 4050 Legato Road, Fairfax, VA 22033.

To ask a Question Now

Please use the WebEx "Q&A" feature:

- Open the "Q&A" window.
- Type in your question.

If calling in via telephone:

 Press *3 to "raise your hand" and to be added to the queue.









